Main Features and Application of a Web-based Irrigation Management Tool for the Plain of Arta

Nikolaos Malamos¹, Ioannis L. Tsirogiannis², Antonis Christofides³, Stavros Anastasiadis⁴, Silvia Vanino⁵

¹Technological Educational Institute of Western Greece, Dept. of Agricultural Technology, 27200 Amaliada, Greece, e-mail: nmalamos@teimes.gr

²Technological Educational Institute of Epirus, Dept. of Agricultural Technology, 47100 Kostakii, Arta, Greece, e-mail: itsirog@teiep.gr

³National Technical University of Athens, Dept. of Water Resources and Environmental Engineering, Iroon Politechniou 5, 15780 Zografou, Athens, Greece, e-mail:

anthony@itia.ntua.gr

⁴Chios, Greece, e-mail: anastasiadis.st00@gmail.com

⁵Consiglio per la Ricerca in Agricoltura e l'Analisi dell'Economia Agraria, 41 Nomentana St., 00161, Rome, Italy, e-mail: vanino@inea.it

Abstract. Agriculture plays a key role in the management of water use. Especially in Greece, irrigation is an essential element of agricultural production and agricultural water use has a substantial share in total water use. The presented study illustrates the key features of the IRMA_SYSTEM, a regional, user-friendly computer/mobile-based, open and free modular software for estimating site specific crop water requirements and irrigation scheduling at multiple scales, from farm to water basin level. The estimation of irrigation water requirements and irrigation scheduling is based on a modification of the FAO 56 approach. The system takes into account historical and forecast agrometeorological data, along with crop and soil-water data to accomplish its tasks. Also, it is fully customizable, allowing the users to add site and crop specific information taking advantage of additional data. Feedback and evaluation procedures are already applied and expected to contribute to the improvement of the system.

Keywords: irrigation scheduling, open source software, agrometeorological information

1 Introduction

According to the EU Water Framework Directive WFD, 2000/60/EC (EU, 2000 (Greek law (GL) 3199; Govern. Gazette (GG) A'280 9-12-2003) and Presidential Decree (PD) 51;GG A'54 8-3-2007)), action is needed to protect waters primary in qualitative but also in quantitative terms. In the framework of the UN Environment Program (UNEP, 2005) it was concluded that a challenge of water-related issues for Mediterranean countries is to integrate water demand management in agriculture and

Copyright @ 2015 for this paper by its authors. Copying permitted for private and academic purposes.

Proceedings of the 7th International Conference on Information and Communication Technologies in Agriculture, Food and Environment (HAICTA 2015), Kavala, Greece, 17-20 September, 2015.

to develop added value tools to optimize efficiency in irrigation. In 2012, the EUreport on identifying water saving potentials in the EU countries mentioned that improving water application efficiency would save 15 to 60% of water use (BIO Intelligent Service, 2012). Also CMMC (2013) predicts a reduction up to 60% in water availability for irrigation in extended Mediterranean areas of EU countries. These facts make optimum irrigation water management a top priority goal. Beyond these, the European Landscape Convention (which was adopted by the Greek state in 2010, GL 3827;GG A'30 25-2-2010) promotes protection, management and planning of natural, rural, urban and peri-urban areas including land, inland water and marine areas and must be also taken into account as an integral part of the environmental and agricultural legislative framework. Among the various measures which member states are proposed to adopt and develop are added value tools to optimize efficiency in irrigation.

The purpose of the present study is to illustrate the key features of such a tool, the IRMA_SYSTEM (<u>http://arta.irrigation-management.eu/</u>), which is a regional, user-friendly computer/mobile-based, open and free modular software for estimating site specific crop water requirements and irrigation scheduling at multiple scales, from farm to water basin level, with high spatial resolution. The system takes into account historical (from the system's stations) and forecast agrometeorological data, along with crop and soil-water data to accomplish the above mentioned tasks. Also, it is fully customizable, allowing the users to add site specific information in order to customize the output of the system, taking advantage of additional information.

Similar systems are: the California Irrigation Management Information System (CIMIS, <u>http://www.cimis.water.ca.gov/</u>), the Hydrotech-DSS (Todorovic et al. 2013) and the ServiziAgronomici e Fitosanitari, Consiglio Irriquo (<u>http://www.agrometeopuglia.it</u>) (AssocodiPuglia, 2008).

2 Materials and Methods

2.1 Study Area

The Region of Epirus (hydrological area GR05; Fig. 1) is located at the North-West part of Greece, it has a total area of 9.203km² (agricultural land corresponds to the 14% of it) and a population of 353.820 p. The plain of Arta (45.329 ha, the biggest of the region), is located at the south edge of Epirus, it is part of the Aracthos and Louros hydrological basins (GR14 and GR46; WFD, 2013) and intersects with Amvrakikos Wetlands National Park.

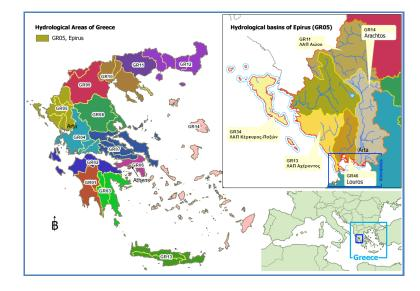


Fig. 1. Hydrological basins of Greece, along with the hydrological basins of Epirus. (WFD, 2013)

2.2 Estimation of daily and hourly potential evapotranspiration, with the Penman - Monteith equation

The Penman - Monteith (PM) equation for the estimation of reference evapotranspiration was developed to describe potential evapotranspiration (PET) of a reference grass crop, which is defined as the rate of evapotranspiration from a hypothetical crop with an assumed fixed height (12 cm), surface resistance (70 sm⁻¹) and albedo (0.23), closely resembling the evapotranspiration from an extensive surface of a disease free green grass cover of uniform height, actively growing, completely shading the ground, and with adequate water and nutrient supply (Allen et al., 1998, Eq. 1). To ensure the integrity of computations, the weather measurements should be made at 2 m (or converted to that height) above an extensive surface of green grass, shading the ground and not short of water. Standard methods are proposed by Allen et al. (1998) to compute the parameters of Eq. 1 from the observed climatic variables.

$$PET = \frac{0.408\Delta(R_n - G) + \gamma \frac{900}{T + 273}u_2(e_s - e_a)}{\Delta + \gamma(1 + 0.34u_2)} \quad (1)$$

where PET is the grass reference evapotranspiration (mm day⁻¹), R_n is the net radiation at the crop surface (MJ m⁻² day⁻¹), G is soil heat flux density (MJ m⁻² day⁻¹), T is mean daily air temperature at 2m height (°C), u_2 is wind speed at 2 m height (m s⁻¹), e_s is saturation vapor pressure (kPa), e_a is actual vapor pressure (kPa), e_s-e_a is

saturation vapor pressure deficit (kPa), Δ is slope of the vapor pressure curve (kPa C⁻¹), and γ is psychometric constant (kPa C⁻¹). This equation uses standard meteorological records of solar radiation (net, short wave, or sunshine duration) or sunshine duration, minimum and maximum air temperature, air humidity (preferably minimum and maximum relative humidity) or wet and dry bulb temperature, and wind speed.

In areas where substantial changes in wind speed, dew point or cloudiness occur during the day, calculation of the PET equation using hourly time steps is generally better than using 24-hour calculation time steps. Such weather changes can cause 24hour means to misrepresent evaporative power of the environment during parts of the day and may introduce error into the calculations. With the use of the IRMA_SYSTEM, automated weather stations, weather data are available for hourly periods. Therefore, the PM equation was applied on an hourly basis (Allen et al., 1998).

2.3 Estimation of irrigation needs

The irrigation needs are estimated based on an approach that is called root zone soil water depletion, which is a simplified soil water balance based on an initial soil moisture condition and runs for a specified time period (*start date, end date*).

The basis for the calculation is the following ormula (Allen et al., 1998):

$$D_{r,i} = D_{r,i-1} - (P_i - RO_i) - IR_{n,i} - CR_i + ET_{c,i} + DP_i$$
(2)

where: i is the current time period (i.e. the current day, or hour), $D_{r,i}$ is the root zone depletion at the end of the previous time period, P_i is the precipitation, RO_i is the runoff, $IR_{n,i}$ is the net irrigation depth, CR_i is the capillary rise, $ET_{c,i}$ is the crop evapotranspiration, DP_i is the water loss through deep percolation.

The following limits were imposed on D₁:

$$\Theta_s \ll D_{r,i} \ll ASM \tag{3}$$

where Θ_s is the soil moisture at saturation and ASM is the total available soil water, which is the difference between Field Capacity (FC) and Permanent Wilting Point (PWP) as they are presented in Fig. 2. This approach is slightly different that the one proposed by Allen et al., 1998, since they propose that $D_{r,i}$ is always positive.

RO_i equals the amount of water that exceeds soil moisture at saturation after heavy rain, i.e.:

$$RO_{i} = P_{i} + \Theta_{i-l} - \Theta_{s} \text{ when } (P_{i} + \Theta_{i-l} - \Theta_{s}) > 0$$

$$\tag{4}$$

where Θ_{i-1} is the soil moisture at the previous time step. CR_i and DP_i are considered zero, since in the case of the Arta plain there is a shallow water table and equilibrium between them is considered.

The equation therefore becomes:

$$D_{r,i} = D_{r,i-1} - P_i - IR_{n,i} + ET_{c,i} + RO_i$$
(5)

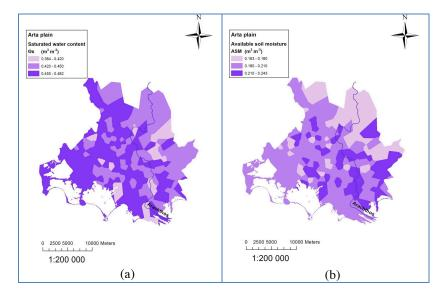


Fig. 2. Saturated water content (Θs) map (a) and Available soil moisture (ASM) map (b) of IRMA_SYSTEM area at Arta plain.

 $ET_{c,i}$ is calculated using crop coefficient approach by multiplying evapotranspiration by crop coefficient Kc (Allen et al., 1998).

Each time the user irrigates, the initial depletion derives from the provided irrigation water volume. An essential simplifying assumption of this method is that each time we irrigate without providing the irrigation water volume, we assume that enough water was applied in order for the soil moisture to reach FC (i.e. zero depletion). Therefore, in this case we have i=1 and $D_{r,l}=0$.

The point i=1 is specified by *start_date*, which is a datetime object. The *initial_soil_moisture* will usually equal FC (this, according to the essential simplifying assumption, means that the crop was irrigated on *start_date*). However, if the crop has not been irrigated recently, *initial_soil_moisture* will be set to another value (such as a soil moisture measurement made at *start_date*).

Soil moisture (Θ_i) and depletion are related with this formula:

$$\Theta_i = FC - D_{r,i} / Root depth$$

So, since the *initial_soil_moisture* is given, D_{r,1} is also known.

The method returns the root zone depletion for end_date in millimeters (mm). Precipitation and ET_c must have non-null records for all days from the day following *start_date* to *end_date*.

(6)

2.4 System Implementation

The system is a product of cooperation between experts in the fields of meteorological data acquisition, agricultural cultivation and landscapes water needs,

irrigation management, irrigation controllers manufacturing and software developers. The general organisation of the system is presented in Fig. 3, while the flowchart of the system modules is presented in Fig. 4.

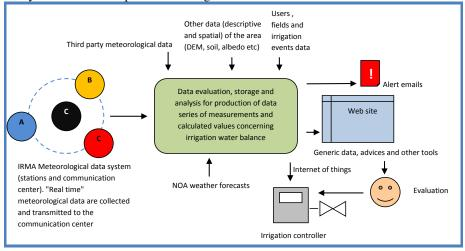


Fig. 3. IRMA_SYSTEM organisation plan

The IRMA_SYSTEM is a user-friendly computer/mobile-based, open and free modular software, with its source available at: <u>https://github.com/openmeteo/aira</u>, under the terms of the GNU General Public License as published by the Free Software Foundation, written in Python and Django, along with NumPy (<u>http://www.numpy.org/</u>) and GDAL - Geospatial Data Abstraction Library (<u>http://www.gdal.org/</u>) modules.

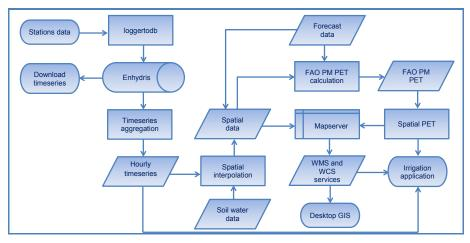


Fig. 4 Flowchart of IRMA system modules

The Enhydris database (<u>http://system.irrigation-management.eu</u>, <u>https://enhydris.readthedocs.org</u>) web interface, with the available meteorological stations is presented in Fig. 5. It includes a map that provides information about the location of each station, together with the identification numbers, water basin, water division, owner and type of the meteorological stations.

Agrometeorological data timeseries and crop water requirements estimations are provided to users and visitors, while irrigation advices and a series of other utilities will be available only to registered users. Users that want more precise results will have to install meteorological and/or soil moisture sensors and dataloggers at their fields.

_	NHYDRIS Stations	Map	i stations	-			Login	Afrikaans	+ Go
List	Advanced Search								
				NUMBER	COMPANY OF THE OWNER OF THE OWNER	The party in the second s	Statistics and the second		and the second
Search	bing			5		21 N. 19 57 9			10-1-1-1-1-1-1-1-1-1-1-1-1-1-1-1-1-1-1-
Find St	ations by name, description	, etc.			7 N 1	MAN ED 20			
			Search						
[]] Dier	olay only stations with time		- Search						
				Kqu	a AAan	SPA 7 Yr	\bigcirc		
Stati	on Catalogue				and a start of the	Φιλιτη Filips			
-					A REAL AREA	Λούρος	Αρτα		
Filter	results by map viewport				- CA COMP	Louros	Arta		
					and the second	1 · · · ·	YY CO	0	
					1 1 1 1 1 1 1 1 1 1 1 1 1 1 1 1 1 1 1	0		Komboti	
					1.64		Section of the sectio	0	
							4 6	A State	
					<u> </u>				A Line and the second
									• • • • • • • • • • • • • • • • • • •
				1	ibre D	ρέβεζα			Map by DIM
						reveza Bov	1700		Map by OIM
10.0	Name di	Water Pario	Water Division	L.	ihe Pi	reveza Bów Vor	toa itsa		Kara Maria
ID ⇔ 1403	Name 🇠 Agios Spiridonas	Water Basin ⇔	Water Division	L.	10 km 3 mi → Owner →	reveza Bov			Map by OIM
		Water Basin ☆ 		Political Division	Owner A TEI of Epirus	Type =			Map by OIM
1403	Agios Spiridonas	Water Basin 🗢 	ΗΠΕΙΡΟΣ	Political Division HITELPOY	Owner C TEL of Epirus TEL of Epirus	Type A Meteorological			Map by DEM
1403 1390	Agios Spiridonas Arta/Vlacherna	-	HREIPOZ HREIPOZ	Political Division HITELPOY APTAI	Downer C TEI of Epirus TEI of Epirus TEI of Epirus	Type Meteorological Meteorological			Map by DEM
1403 1390 1414	Agios Spiridonas Arta/Vlacherna Flaboura (Euroferm) Foteino - Community Office GOE5 - Vigle	-	нпезнох нпезнох нпезнох нпезнох нпезнох	Political Division HREIPOY APTAZ HREIPOY HREIPOY HREIPOY	TEL of Epirus TEL of Epirus TEL of Epirus TEL of Epirus TEL of Epirus	Type Meteorological Meteorological Meteorological Meteorological Meteorological			Map by OIM
1403 1390 1414 1410 1405 1412	Agios Spiridonas Arta/Viachema Floboure (Euroferm) Foteino - Community Office GOE5 - Vigle Kalobatos	-	HREIPOZ HREIPOZ HREIPOZ HREIPOZ HREIPOZ HREIPOZ	Political Division HITELPOY H	Owner Owner TEt of Epirus	Type Type Meteorological Meteorological Meteorological Meteorological Meteorological			Map by OIM
1403 1390 1414 1410 1405 1412 1409	Agios Spiridonas Arta/Viacherna Flaboure (curoferm) Foteino - Community Office GOEB - Vigle Kalobatos Kalobatos	-	HREIPOZ HREIPOZ HREIPOZ HREIPOZ HREIPOZ HREIPOZ	Political Division HITELPOY APTAZ HITELPOY HITELPOY HITELPOY HITELPOY	Owner TEI of Epirus	Type & Kou Von Meteorological Meteorological Meteorological Meteorological Meteorological Meteorological			Map by DEM
1403 1390 1414 1410 1405 1412 1409 1404	Agios Spiridonas Arta/Vlacherna Plaboure (Euroferm) Foteina - Community Office GOEB - Vigle Kalobatos Kaloguros Bridge Kambi	-	нпетрох нпетрох нпетрох нпетрох нпетрох нпетрох нпетрох нпетрох	Political Division HIELPOY APTAZ HIELPOY HIELPOY HIELPOY HIELPOY HIELPOY HIELPOY HIELPOY HIELPOY	Owner Owner TEI of Epirus	Type Store S			Map by OIM
1403 1390 1414 1410 1405 1412 1409 1404 1407	Agios Spiridonas Arta/Viacherna Hoboure (Euroferm) Foteino - Community Office GOES - Vigle GOES - Vigle Kalobatos Kaloguros Bridge Kambi Kampol		HREIPOZ HREIPOZ HREIPOZ HREIPOZ HREIPOZ HREIPOZ HREIPOZ HREIPOZ	Political Division Hnttroy Apraz Hnttroy	Cowner Control	Type Book States			Map by DEM
1403 1390 1414 1410 1405 1412 1409 1404 1407 1389	Agios Spiridenas Arta/Viachama Haboura (Eurofarm) Fotelina - Community Office GOES - Vigia Kalobatos Kaloguros Bridge Kambi Kampoti Komboti	-	HIELPOZ HIELPOZ HIELPOZ HIELPOZ HIELPOZ HIELPOZ HIELPOZ HIELPOZ HIELPOZ		TEI of Epirus TEI of Epirus	Type Meteorological Meteorological Meteorological Meteorological Meteorological Meteorological Meteorological Meteorological Meteorological			Map by OIM
1403 1390 1414 1405 1405 1412 1409 1404 1407 1389 1406	Agios Spiridonas Arta/Vilachama Haboura (Euroferm) Foteina - Community Office GOES - Vigle Kalobatos Kalobatos Kambot Kamboti Komboti Komboti		HREIPOZ HREIPOZ HREIPOZ HREIPOZ HREIPOZ HREIPOZ HREIPOZ HREIPOZ HREIPOZ HREIPOZ	Political Division Hntlinoy APTA2 Hntlinoy Hntlinoy Hntlinoy Hntlinoy Hntlinoy Hntlinoy Hntlinoy Hntlinoy	TEL of Epirus TEL of Epirus	Type ************************************			Map by OIM
1403 1390 1414 1410 1405 1412 1409 1404 1407 1389 1406 1411	Agios Spiridonas Adulos Spiridonas Haboura (Eurofarm) Poteina - Cammunty Office GOEs - Vijel Kalobatos Kalobatos Kamboti Kamboti Kamboti Kamboti		HREIPOZ HREIPOZ HREIPOZ HREIPOZ HREIPOZ HREIPOZ HREIPOZ HREIPOZ HREIPOZ	 Political Division 	Dami Demi TEL of Epirus TEL of Epirus	Type A Meteorological Meteorological Meteorological Meteorological Meteorological Meteorological Meteorological Meteorological Meteorological Meteorological Meteorological Meteorological			Map by OIM
1403 1390 1414 1410 1405 1412 1409 1404 1407 1389 1406 1411 1415	Agios Spiridonas Arta/Viacharna Haboura (Curofarm) Folalioa - Community Office COEB - Vigie Kalobatos Kalobatos Kampoli Komoli Komonia Koproina Pantanaesa		нпезиог н	Political Division miniprov APTA2 Miniprov	Owner Privation Tet of Epirus	Type Type Neteorological Meteorological Meteorological Meteorological Meteorological Meteorological Meteorological Meteorological Meteorological Meteorological Meteorological Meteorological Meteorological			Map by OIM
1403 1390 1414 1410 1405 1412 1409 1404 1407 1389 1406 1411 1415 1413	Agios Spiridonas Adulos Spiridonas Haboura (Eurofarm) Poteina - Cammunty Office GOEs - Vijel Kalobatos Kalobatos Kamboti Kamboti Kamboti Kamboti		HREIPOZ HREIPOZ HREIPOZ HREIPOZ HREIPOZ HREIPOZ HREIPOZ HREIPOZ HREIPOZ	 Political Division 	TEL of Epirus TEL of Epirus	Type A Meteorological Meteorological Meteorological Meteorological Meteorological Meteorological Meteorological Meteorological Meteorological Meteorological Meteorological Meteorological			Map by OIM

Fig. 5. The Enhydris database web interface

Agriculturalists, green infrastructure managers, farmers and gardeners will be able to use the system for setting up irrigation schedules, plan and record irrigation events as well as self-training regarding irrigation management.

Figure 6 presents the home page of the system. The main feature is the map presentation of the different variables, in daily time scale, that are involved in the irrigation requirements methodology presented above, such as: Rainfall, Potential Evapotranspiration, Humidity, Temperature, Wind speed and Solar Radiation, with high spatial resolution of 70×70 m grid. The maps are produced by implementing the Inverse Distance Weighting (Burrough and McDonnell, 1998) method for spatial interpolation, found in the GDAL library.

The system provides this information of the study area, through the WMS service provided by the Mapserver that was set for the purposes of the present project (<u>http://mapserver.org/</u>). The historical data are kept from 1/1/2015 onwards, while several maps produced by satellite images are also available.

Registered users can add their fields into the system (Fig. 7) using a map, in order to pinpoint the geographic location of each field, with the help of the Hellenic Cadaster orthophoto imagery basemap (http://gis.ktimanet.gr/wms/ktbasemap) that allows zoom in scales up to 1 m. The user should provide information regarding the

field's area, crop, irrigation type and strategy. Also, a list of the user's already register fields is available at the bottom of the page.

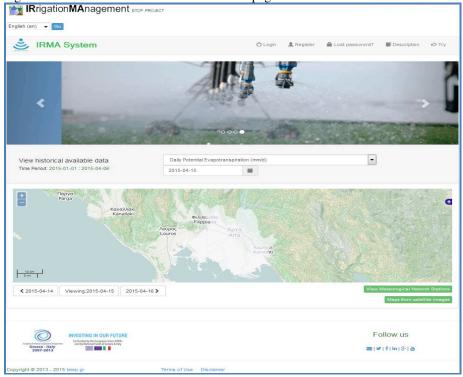


Fig. 6. IRMA_SYSTEM front page

If appropriate information is available to the registered users, they are able to modify the properties of each field, based on this information, as shown in Fig. 7. This information consists of parameters grouped in three major categories:

- Irrigation Management
- Crop Parameters
- Soil Parameters

Irrigation Management includes information regarding irrigation efficiency and strategy. Crop includes information regarding the crop coefficient (Kc), the maximum allowed depletion factor (MAD), the estimated maximum and minimum root depth. Soil includes information regarding the FC, PWP and Θ_s . Appropriate ranges and the system's default values, according to literature, are available to the user in order to provide guidance.

Update Field	
Et en las pa ad your Fals basedrate	
Field Name	Irrigation Management
Maize	
Irrigated Field Area (m ²)	Irrigation efficiency
5000	0.05 - 1.0
Longitude (WG\$84)	"Value from system's database: 0.75 Irrigation Optimizer
20.88408	0.5 - 2.0
Latitude (WGS84)	"Value from system's database: 1.0
39.13538	
Сгор Туре	Crop
Maize, Field (grain) (field corn)	Кс
Irrigation Type	0.10 - 1.50
Sprinkler irrigation	"Value from system's database: 0.75
Irrigation Optimizer	Maximum Allowable Depletion
IRT (75% Inet)	0.00 - 1.00
Vuse Custom Parameters	"Value from system's database: 0.55
Update Back	Estimated root depth (max)
C DOOL	U.2 - 4.0 III

Fig. 7. The Update Field module of the IRMA_SYSTEM

Since the initial soil moisture is included in the initial conditions of the soil water balance module of the IRMA_SYSTEM, register users should add the irrigations that they have applied for each field, in order to get the appropriate irrigation advices. If the user does not provide information about the applied irrigation water volume, the system assumes that the applied water was enough in order for the soil to reach field capacity. Figure 8 depicts the irrigation events list module of the IRMA_SYSTEM.

English (en) 👻 Go				
送 IRMA System			🔒 Home	🕒 Logout
$\mathcal{O}^{\rm s}$ You have ${\bf 2}$ Irrigation Events in your database.				×
Add Irrigation Event				
Datetime (Y-M-D h:m:s)	Listo	Soil moisture test-S08 TEI	ARTAS Irrigation Events	
Datetime (Y-M-D h:m:s)				
Applied Irrigation Water (m3)	#id	Datetime	Applied water (m ³)	
Applied Irrigation Water (m3)	11	Jan. 30, 2015, 8 a.m.	20	Delete
Add	20	March 31, 2015, 8 a.m.	20	Delete

Fig. 8. The Irrigation Events list module of the IRMA_SYSTEM

達 IRMA System C+ Logout A Home d 10 km Field Info: Malze is gr Irrigation Adv Based on the available i Show / Hide Table Date Ks Irrigation VVater Amount (mm) 17/04/2015 08:00:00 1.00 70.32 more options, refer to the irrigat 요즘 Impetion Events 🚔 Impetion Report 🛃 Field Info: Soll m Irrigation Advice Based on the available info uld be anniled accord ng to the follo Show / Hide Table For more options, refer to the irr 🕮 🖻 Intigation Events 📔 🟥 Intigation Report 🛛 🛃 Intigation Perfo

Since the registered users provide the above information, the system produces detailed irrigation advice estimates, in hourly basis, based on both historical and forecast data as presented in Figures 9, 10.

Fig. 9. Irrigation advice module of the IRMA_SYSTEM

2.5 Evaluation and Feedback

A feedback procedure will be available for users that want to contribute to the improvement and evolution of the system by evaluating it. A series of training seminars for agriculturalists, which are expected to be the main type of users (in order to analyze the provided information before make relevant suggestions to farmers and green spaces managers) will follow the development. Also special seminars for end users, in order to have a basic understanding of the system operation will be made. Relevant training and help material will be available at the tool's web site.

Field evaluation will be held for both agriculture and landscaping case studies, against soil moisture readings from installed sensors at the agrometeorological stations and irrigation water amount recordings.

1174_1170	vstem						🔒 Home 🛛 🔂 Logout
Field Name: Maize				Сгор Ту	rpe: Maize, Field (g	rain) (field	corn) using custom parameters
		and a state		Kc: 0.75 Maximu Field C: Soil mo	ed root depth (m 5 um Allowable Dep apacity: 39.2% isture at saturation eent Wilting Point:	letion: 18. on (0 s): 50	0%
1/2		G		Irrigatio	on System Type: S	prinkler irri	gation using custom parameters
	2	4			on efficiency facto		
			10045				
	Forecast Period: 17/04/ Precipitation (mm)	/2015 to 19/0- ETc (mm)	4/2015 Depletion (mm)	Soil moisture (%)	Irrigate ?	Ks	Irrigation Water Amount (mm)
Date	Precipitation	ETc	Depletion		Irrigate ? NO	Ks 1.00	
Date 17/04/2015 00:00	Precipitation (mm)	ETc (mm)	Depletion (mm)	(%)			(mm)
Date 17/04/2015 00:00 17/04/2015 01:00	Precipitation (mm)	ETc (mm) -0.02	Depletion (mm) 69.85	(%) 34.0	NO	1.00	(mm) 0.00
Date 17/04/2015 00:00 17/04/2015 01:00 17/04/2015 02:00	Precipitation (mm) 0.00 0.09	ETc (mm) -0.02 -0.02	Depletion (mm) 69.85 69.76	(%) 34.0 34.0	NO	1.00	(mm) 0.00 0.00
Date 17/04/2015 00:00 17/04/2015 01:00 17/04/2015 02:00 17/04/2015 03:00	Precipitation (mm) 0.00 0.09 0.00	ETC (mm) -0.02 -0.02 -0.02	Depletion (mm) 69.85 69.76 69.74	(%) 34.0 34.0 34.0	NO NO NO	1.00 1.00 1.00	(mm) 0.00 0.00 0.00
Date 17/04/2015 00:00 17/04/2015 01:00 17/04/2015 02:00 17/04/2015 03:00 17/04/2015 04:00	Precipitation (mm) 0.00 0.09 0.00 0.00	ETC (mm) -0.02 -0.02 -0.02 -0.01	Depletion (mm) 69.85 69.76 69.74 69.73	(%) 34.0 34.0 34.0 34.0	ои NO NO NO	1.00 1.00 1.00 1.00	(mm) 0.00 0.00 0.00 0.00
Date 17/04/2015 00:00 17/04/2015 01:00 17/04/2015 02:00 17/04/2015 03:00 17/04/2015 05:00	Precipitation (mm) 0.00 0.09 0.00 0.00 0.00	ETc (mm) -0.02 -0.02 -0.02 -0.01 -0.02	Depletion (mm) 69.85 69.76 69.74 69.73 69.73	(%) 34.0 34.0 34.0 34.0 34.0	NO NO NO NO NO	1.00 1.00 1.00 1.00 1.00	(mm) 0.00 0.00 0.00 0.00 0.00
Date 17/04/2015 00:00 17/04/2015 01:00 17/04/2015 02:00 17/04/2015 03:00 17/04/2015 05:00 17/04/2015 05:00 17/04/2015 06:00	Precipitation (mm) 0.00 0.09 0.00 0.00 0.00 0.00	ETC (mm) -0.02 -0.02 -0.02 -0.01 -0.02 -0.02	Depletion (mm) 69.85 69.76 69.73 69.71 69.70	(%) 34.0 34.0 34.0 34.0 34.0 34.0 34.0	NO NO NO NO NO	1.00 1.00 1.00 1.00 1.00 1.00	(mm) 0.00 0.00 0.00 0.00 0.00 0.00
The calculations for a state of the calculations for a state of the calculations for a state of the calculation of the calc	Precipitation (mm) 0.00 0.09 0.00 0.00 0.00 0.00 0.00	ETC (mm) -0.02 -0.02 -0.02 -0.01 -0.02 -0.02 -0.01	Depletion (mm) 69.85 69.76 69.74 69.73 69.71 69.70 69.69	(%) 34.0 34.0 34.0 34.0 34.0 34.0 34.0 34.0 34.0	NO NO NO NO NO NO	1.00 1.00 1.00 1.00 1.00 1.00 1.00	(mm) 0.00 0.00 0.00 0.00 0.00 0.00 0.00

Fig. 10. Detailed irrigation report module of the IRMA_SYSTEM.

3 Conclusions

The IRMA_SYSTEM is an added value regional management and planning tool designed to contribute along with the other tools of IRMA project (<u>http://www.irrigation-management.eu/</u>) to the improvement of efficiency in irrigation techniques and irrigation scheduling from farm to water basin level, with high spatial resolution.

It is a user-friendly computer/mobile-based, open and free modular software that provides crop water requirements estimations and irrigation advices to users and visitors, based on agrometeorological data timeseries and a modified FAO 56 approach.

The system is fully customizable, allowing the users to add site and crop specific information in order to customize the output of the system, taking advantage of additional information.

It is easily expandable, since the individual modules are independent of the number of stations and accepts all kinds of forecast data.

The feedback and experimental evaluation procedures will contribute to the further improvement and versatility of the system, aiming at increased experience gain at regional level with different type of farms, crops and soil water information.

Acknowledgments. This work has been co-financed by EU / ERDF (75%) and national funds of Greece and Italy (25%) in the framework of the European Territorial Cooperation Programme (ETCP) GREECE-ITALY 2007-2013 (www.greece-italy.eu): IRMA project (www.irrigation-management.eu), subsidy contract no: I3.11.06.

References

- Allen, R.G., Pereira, L.S., Raes, D., Smith, M. 1998. Crop evapotranspiration -Guidelines for computing crop water requirements - FAO Irrigation and drainage paper 56. FAO, Rome.
- AssocodiPuglia, 2008. Agronomical and Crop Protection services, Irrigation advice. Available at: http://www.agrometeopuglia.it/opencms/opencms/ Agrometeo/Irrigazione/consiglioIrriguo. Accessed: 1/2/2014 (in Italian)
- 3. BIO Intelligent Service, 2012. Water savings potential in agriculture in Europe: finding from the existing studies and application to case studies.
- 4. Burrough, P.A. and McDonnell, R.A., 1998. *Principles of Geographical Information Systems*. New York: Oxford University Press.
- 5. CMMC (Euro-Mediterranean Centre on Climate Change), 2013. Regional Assessment of Climate Change in the Mediterranean. Available at: http://www.eea.europa.eu/data-and-maps/indicators/water-requirement-1/assessment, accessed: 1/9/2014.
- 6. EU European Union 2000. The EU Water Framework Directive integrated river basin management for Europe. Available at: http://ec.europa.eu/environment/water/water-framework/index_en.html.
- Todorovic, M., Cantore, V., Riezzo, E.E., Zippitelli, M., Gagliano, A., and Buono, V., 2013. HYDRO-TECH: An integrated decision support system for sustainable irrigation management (i): Main algorithms and field testing. *In*: N. Lamaddalena, M. Todorovic, and L.S. Pereira, eds. *1st CIGR Inter - Regional Conference on Land and Water Challenges*. Bari: CIHEAM-IAMB, 87.
- UNEP United Nations Environment Program 2005. Mediterranean Strategy for Sustainable Development - A Framework for Environmental Sustainability and Shared Prosperity. UNEP(DEC)/MED WG.277/4. Available at: <u>http://www.un.org/esa/sustdev/natlinfo/indicators/egmIndicators/MSSD_latest_eng.pdf</u>.
- 9. WFD, Special Secretariat for Water (Greek State), 2013. Management plan for the hydrological basins of Epirus (GR05). Athens (in Greek).